#### **Town of Markham and Richmond Hill**


- > The vivaNext rapidway will connect the emerging new downtowns that are planned for the centres of Markham and Richmond Hill
- > VivaNext will support each town as it grows into the future
- > Each town has its own growth strategies, urban design priorities and land use vision
- > We have taken care to work closely with Markham and Richmond Hill planners to respect their communities' objectives
- > The vivaNext rapidway will complement and enhance local land use and urban design priorities



#### Markham Centre




#### **Richmond Hill Centre**





# part of a seamless region-wide transit network

- > The Highway 7 rapidways are part of the vivaNext plan to build a modern, efficient rapid transit network that connects York Region's urban centres and enriches our communities
- > The plan includes rapidways on Highway 7 in Richmond Hill and Markham as well as two subway extensions and two proposed light rail transit lines





## vivaNext route map











# relieving traffic congestion on highway 7





# shaping development on highway 7

- > Improved transit access
- Helps shape successful urban renewal along the route
- Encourages building of attractive, pedestrian-friendly places for people to live, work, shop and play





1 bayview avenue to chalmers road



2 rockwell road to west beaver creek road



3 west beaver creek road to east beaver creek road




4 east beaver creek road to east of highway 404



5 allstate parkway to woodbine avenue




6 lunar crescent to east of montgomery court



7 rodick road to town centre boulevard

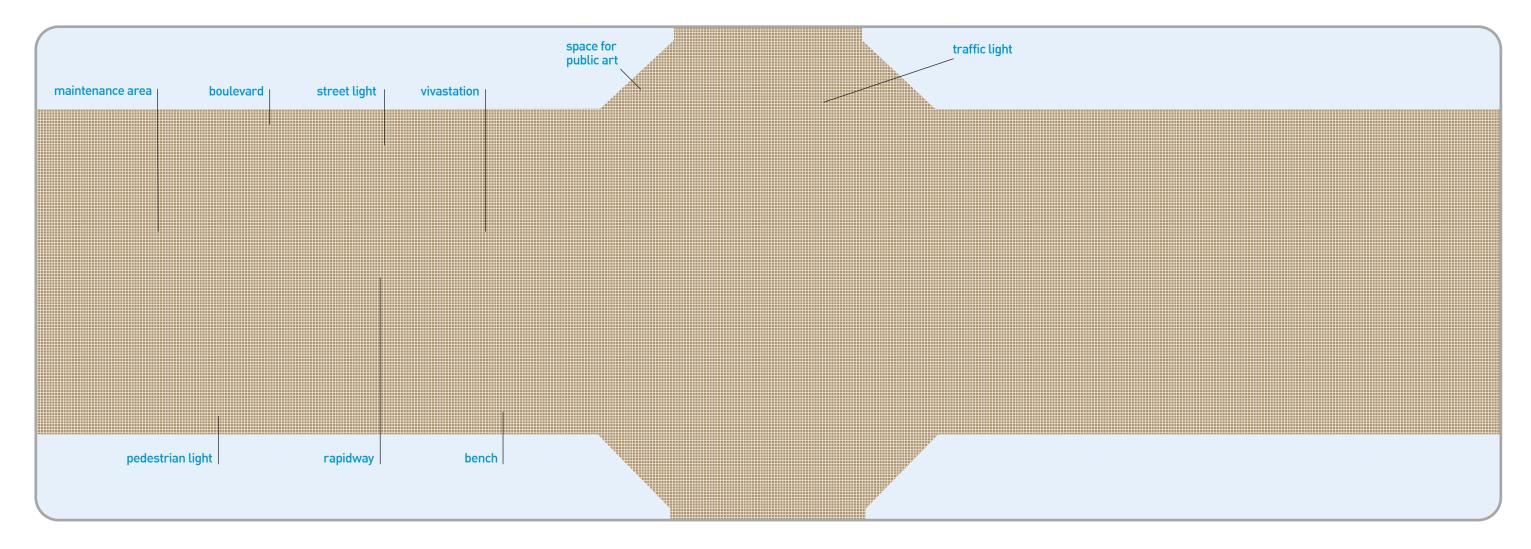


8 south town centre boulevard to enterprise drive



## pedestrian-friendly intersections along highway 7

- > No right turns will be permitted on red lights at signalized intersections along Highway 7
- > This change will make it safer and easier for pedestrians to cross intersections and access vivastations located in centre lanes along rapidways





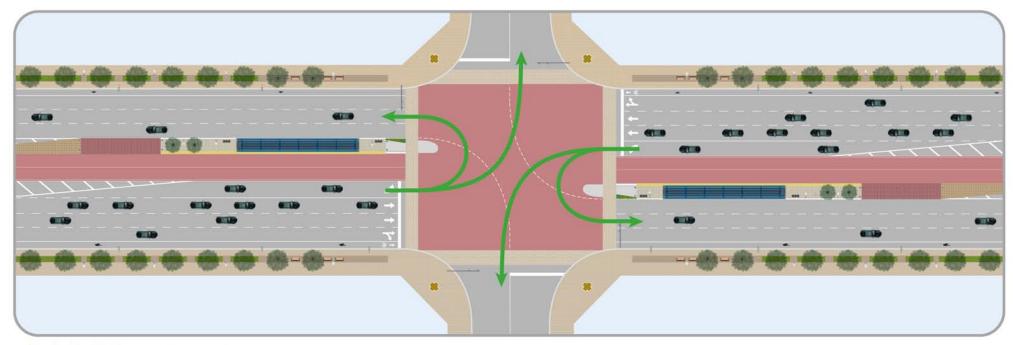




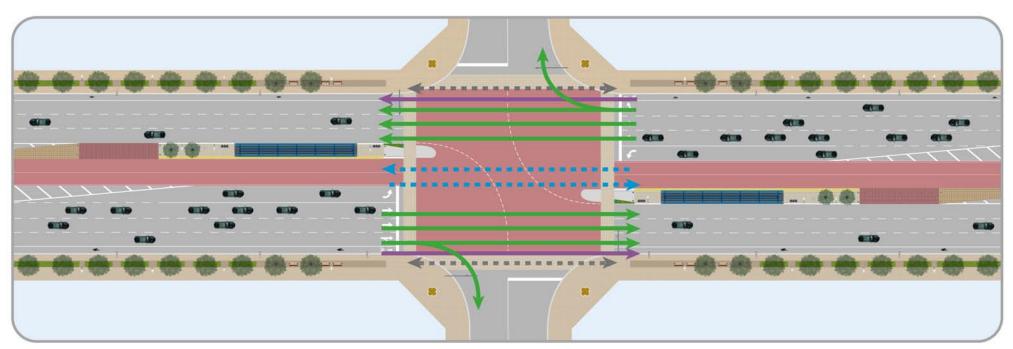


## how traffic flow will operate at 4-way intersections

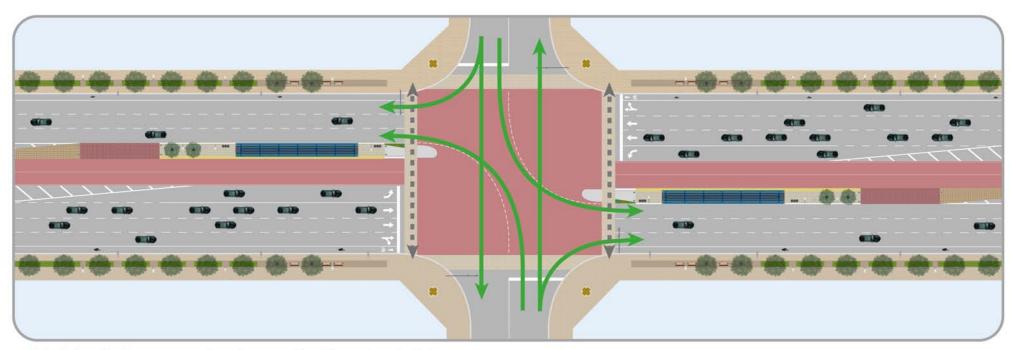




first signal phase: left and u-turns



second signal phase: general traffic, pedestrians and viva rapid transit



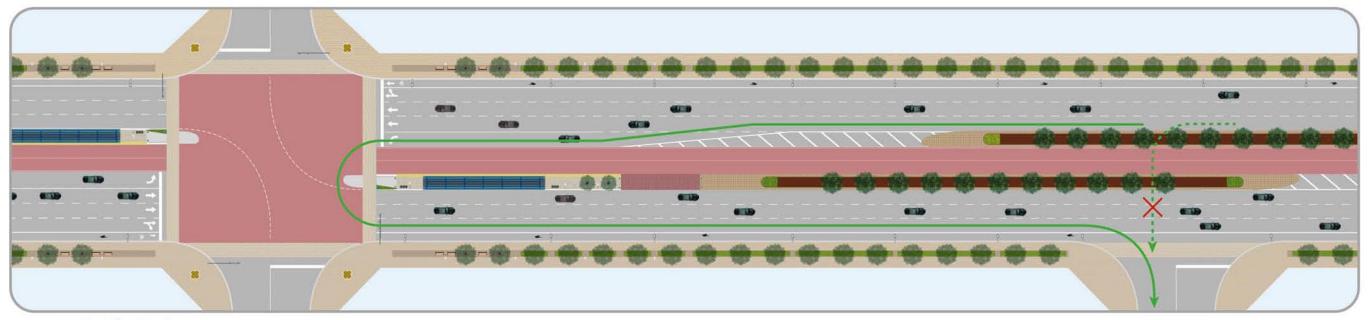
third signal phase: cross street general traffic and pedestrians



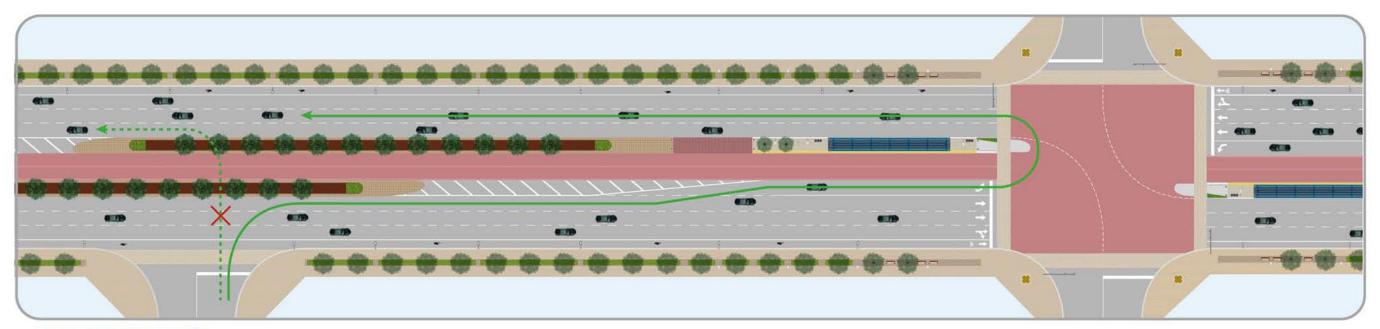
## safer, more convenient left turns across highway 7

- > Improved mid-block access across Highway 7
- > Drivers will proceed to nearest signalized intersection and follow dedicated u-turn lights to safely and conveniently complete turns





access to side streets

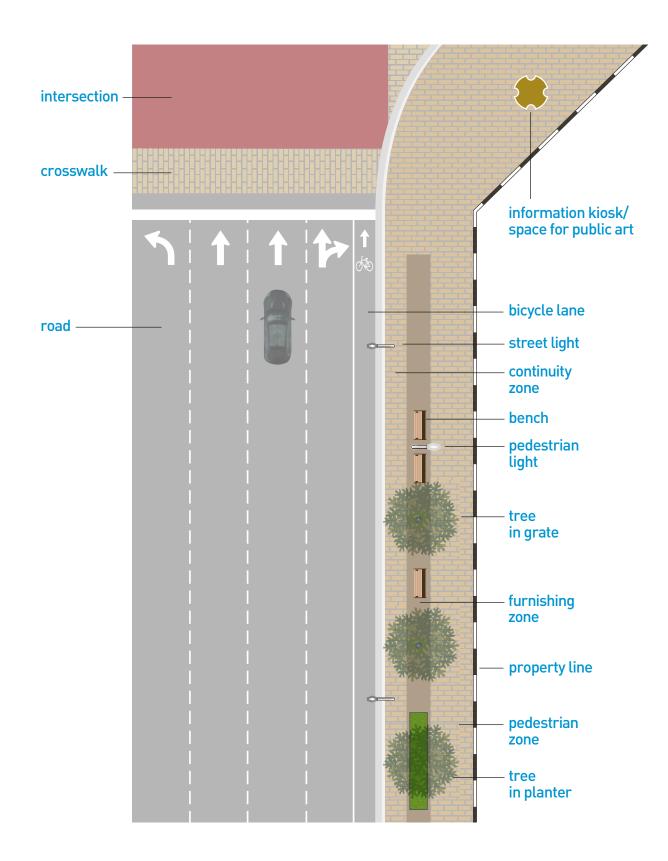


access from side streets




#### attractive, welcoming streetscapes

- > Landscaped areas, comfortable seating, improved lighting, and attractive architectural elements will transform Highway 7 into a key destination for people to meet, gather and socialize
- > The combination of great transit access and wider, pedestrian-friendly sidewalks will encourage businesses and developers to offer more choices to work, dine, relax, live and shop











#### new vivastations will provide greater comfort and convenience







way finding signage provides riders with easy and quick direction



energy-efficient lighting throughout for greater safety and comfort



ample seating inside and out provides greater personal space and comfort



flexible cash, pass and Presto fare machines



# environment and green, open spaces are priorities

- > Our project plans to mitigate any negative impacts to the environment and explores opportunities to increase green, open spaces
- > Key project legacy: up to 30% more trees to be planted along Highway 7








#### street tree selection







#### building a rapidway step-by-step

> Every effort will be made to minimize the impacts of construction and ensure that traffic keeps moving as smoothly as possible. However, progress is dependent on a number of factors, including weather and scheduling; these factors may affect timing.



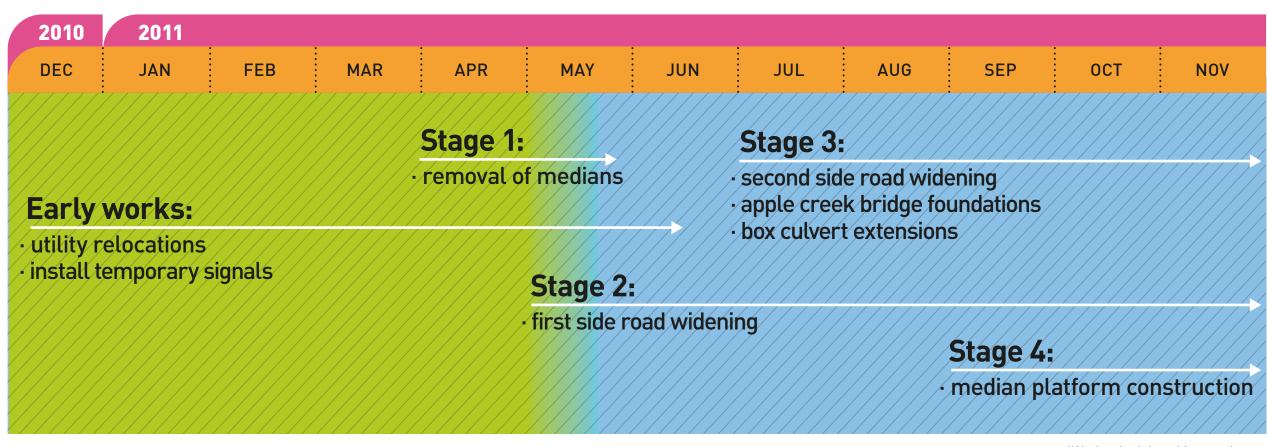
- 10. Line painting of roadways and crosswalks
- Complete paving of roadways and rapidways
- 8. Install electrical work including VMS, TVM, lighting, and cameras
- 7. Build canopy foundations and canopy structure
- 6. Install permanent traffic signals
- 5. Landscape boulevards and install street lights
- 4. Construct new lane widenings
- 3. Remove existing curbs and gutters
- 2. Remove existing median and repave median
- 1. Relocate existing underground utilities and install temporary traffic signals



#### how construction will continue to unfold in 2011



- > Detail design work and some utility relocations got underway in 2010
- > Utility relocations will continue as well as temporary traffic signal installation
- > Main road construction of the rapidways will commence in Spring of 2011 and progress generally from the west side of the project [west of 404] to the east



\*Work schedule subject to change.



## bayview station concept

- > Bayview station will be a curbside platform, unlike other median vivastations
- The platform will be built after the road widening work is completed
- Construction of the platform will commence in June 2011
- A temporary Viva shelter will be put in place, however service will not change
- Temporary sidewalks will route pedestrians around the construction zone
- Pedestrian access to the staircase leading up to Bayview Ave.
  will also be maintained during construction



#### north tower




west and east elevation



south elevation



north elevation

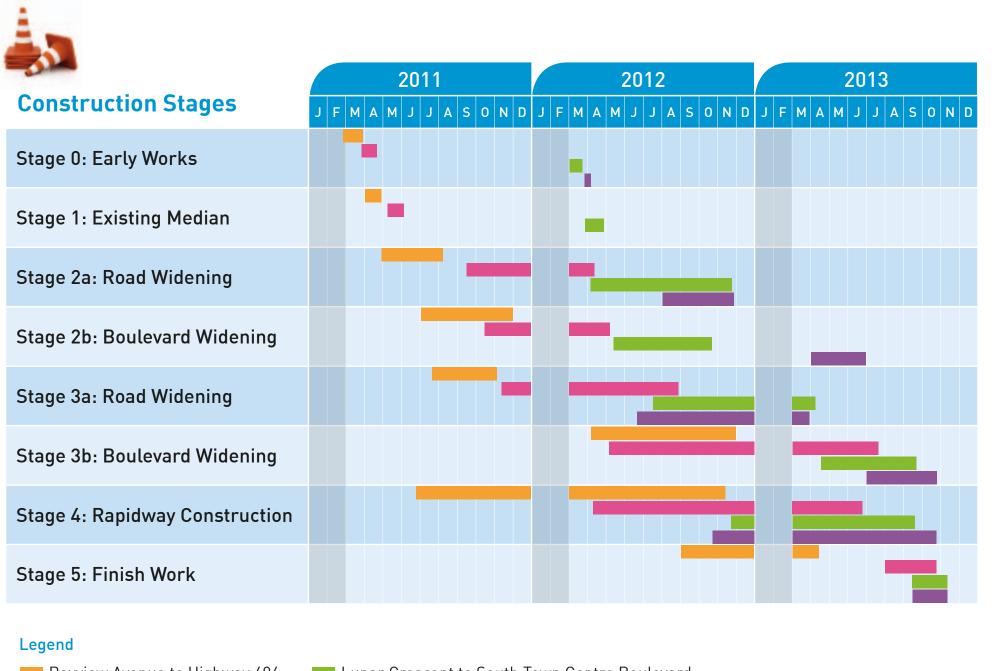








#### high level 3-year schedule











Bayview Avenue to Highway 404Highway 404 to Lunar Crescent

Lunar Crescent to South Town Centre BoulevardSouth Town Centre Boulevard to Enterprise Drive



### safety during construction

- > Keeping drivers, pedestrians, cyclists and workers safe during construction is a top priority
- > York Region is currently reviewing the optimal future speed limit along Highway 7, for the construction phase and also for when the rapidway is completed

- > Cyclists may find it more convenient to use alternate routes during construction
- > We will provide clear, easy-to-understand signs so drivers and pedestrians are aware of alternate access points for businesses









## access for pedestrians

- > Pedestrian convenience is a top priority
- > When sidewalks have to be temporarily re-routed, there will be clear signs showing pedestrians where to go
- > Signs and temporary sidewalks where needed will make it easy to locate and access your favourite stores and other businesses
- > If transit stops are temporarily relocated, signs will be posted describing the new location and the easiest way to get there









## preparing site for main road construction

- > Early works construction is an important part of the process that prepares the work site for main road construction
- Soil identified as contaminated during soil testing [i.e. around former gas stations] is removed and the area cleaned up
- Utility lines located in the construction zone [i.e. phone, hydro, gas, cable] are relocated
- Trees and shrubs are relocated and/or removed, with up to 30% more being replanted as part of the project

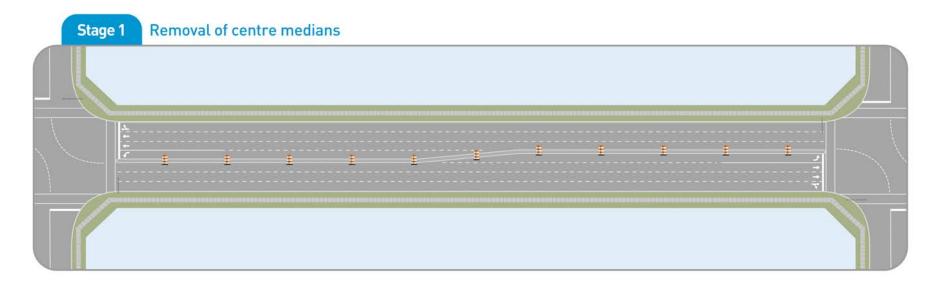


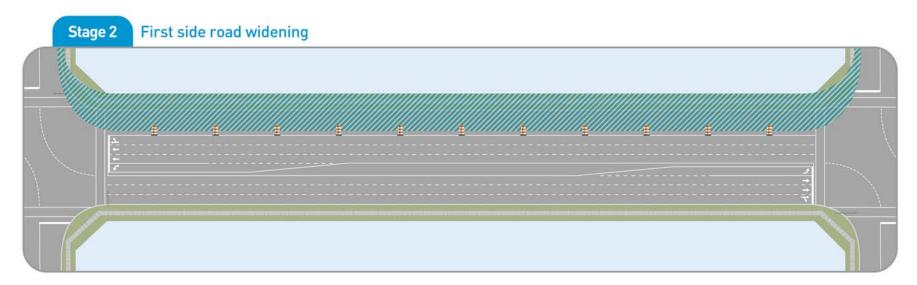


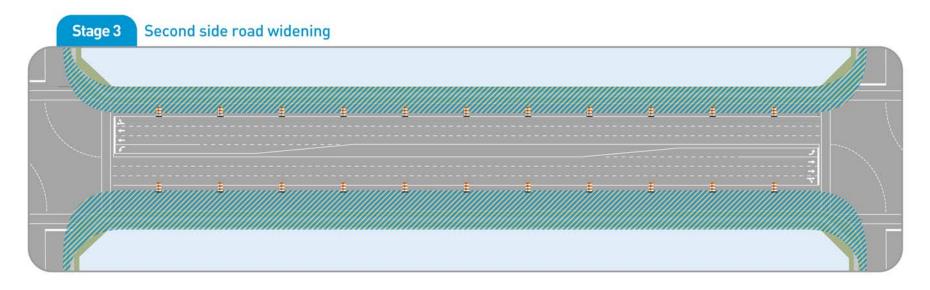
#### main road construction staged to minimize disruption

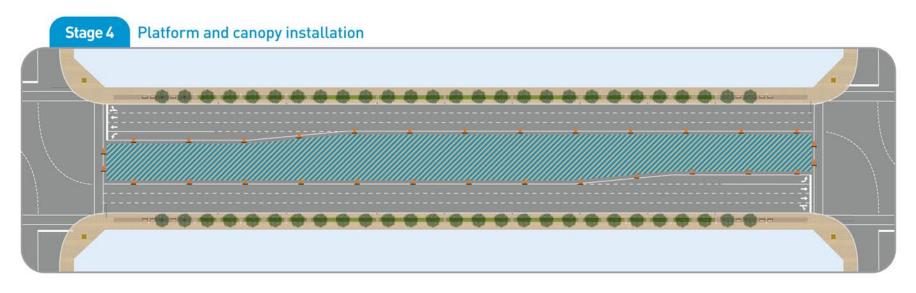
- > Main road construction will be staged. Work will take place on both the north and south side of Highway 7; however, not in the same area
- > Minimizes disruption to local community, transit users and drivers
- > Allows same number of existing traffic lanes to remain open during construction













## rapidway route and stations — bayview to warden



- > The first new rapidway station has been built and is in operation at the northeast corner of Enterprise Drive and Warden Avenue in Markham
- > There will be 11 additional vivastations built along Highway 7 East
- > These new stations will create a beautiful street presence with their airy glass canopies as growth continues to develop
- > Check out the future of rapid transit in York Region





## supporting local businesses throughout construction

- > We are committed to minimizing construction impact on local businesses, by:
  - Profiling local businesses on vivaNext website
  - Ensuring customer access to businesses is maintained
  - Providing open-for-business signage to encourage customer traffic
  - Working with Chamber of Commerce and Board of Trade











#### keeping you informed throughout construction

- > Coping with construction is a lot easier when you know what to expect, where, and for how long
- > It also helps to be reminded of all the great benefits you will enjoy at the end of it all
- > Sign up for email updates at vivanext.com

- > You can readily find answers to any questions you may have through:
  - Regular project newsletters and bulletins
  - · Your Community Liaison, Nimisha Raja
  - The vivaNext Project Information Centre opening Spring 2011
  - The vivaNext website and social media channels
  - Public open houses



















